Date Received\_\_\_\_\_

COUNTY OF SAN MATEO DEPARTMENT OF PUBLIC WORKS ROAD OPERATIONS – PERMITS COUNTY GOVERNMENT CENTER 752 Chestnut St Redwood City, CA 94063



## Traffic Control Request Application

(Parking Restrictions)

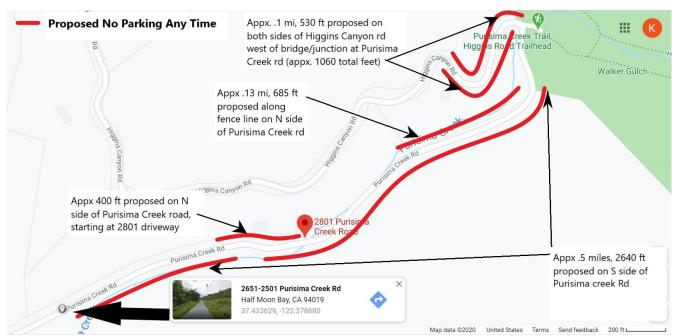
## Contact information (Please type or print clearly):

Name	2
Addr	ess
City_	
Telep	honeEmail Address
Site I	information (if different from address):
Street	t Address or Nearest Intersection:
Brief Statement of Problem:	
Attac	hed site plan showing location of proposed restrictions.
<i>Parki</i>	Time Limited Parkinghrs orminutes  No Parking Time Restricted Parking. (Please specify time fromto)  Disabled Parking Loading Zone. (Please specify time fromto)
	For Office Use Only
	Site Visited GIS Map reviewed and updated as required Staff □ approved □ denied because
	Fee Paid by Applicant. Amount \$ Cash \( \text{Check } # \)  (Fee Rates: \$53 per location + \$10 per foot to be paid by applicant upon approval by Board of Supervisors)  \( \text{Board Approval Date } \)

Send to 752 Chestnut St. Redwood City, CA 94063 Or email <a href="mailto:dpwtraffic@smcgov.org">dpwtraffic@smcgov.org</a> Or Fax 650-366-7238

## PURISIMA CREEK RD and HIGGINS CANYON RD NO PARKING ZONE PROPOSAL







## PURISIMA CREEK ROAD and HIGGINS CANYON ROAD PARKING PROPOSAL PHOTO DIAGRAM



**PHOTO 1**: End of proposed No Parking zone, fence line, looking west. However, it is currently posted No Parking Anytime by neighbor/private property owner



**PHOTO 2**: Purisima Creek Rd east of fence line in Photo 1, looking west; Proposed No Parking Anytime South Side of road



**PHOTO 3**: Looking west from 2801 Purisima Creek Rd, No Parking Anytime proposed along North side starting at mailbox. No Parking zone on South side except at safe pullout pictured top center



PHOTO 4: Looking West on Purisima Creek Road, Proposed No parking along south side



PHOTO 5: Looking east on Purisima Creek Road proposed No Parking Anytime on South side of road



**PHOTO 6**: Looking west on Purisima Creek Road, Proposed No Parking Any Time along south side due to steep angle and mud issues in winter



PHOTO 7: Looking west on Purisima Creek Rd, Proposed No Parking on either side at fence line



**PHOTO 8:** Looking west on Higgins Canyon Road at Purisima Creek Road junction, Proposed No Parking Any Time on both sides of road starting immediately west of bridge



PHOTO 9: Looking east on Higgins Canyon Road back to bridge at junction with Purisima Creek Rd



**PHOTO 10**: Looking east on Higgins Canyon Road. Proposed end of No Parking zone at wide pullout on North side of road

