

Planning and Building Performance Report

Steve Monowitz

July 15, 2014



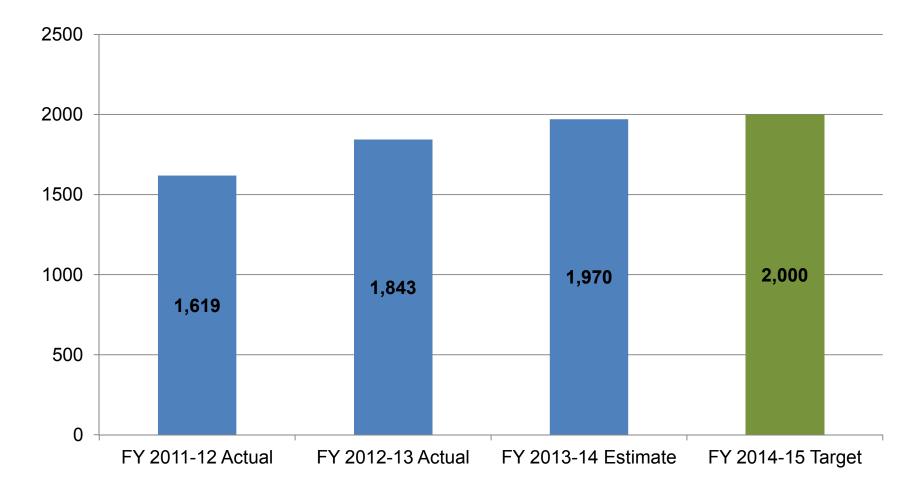


Planning and Building Mission

 The Planning and Building Department serves the County and its communities through the preparation and administration of land use plans and regulations and by ensuring development proposals conform with applicable zoning and building requirements.



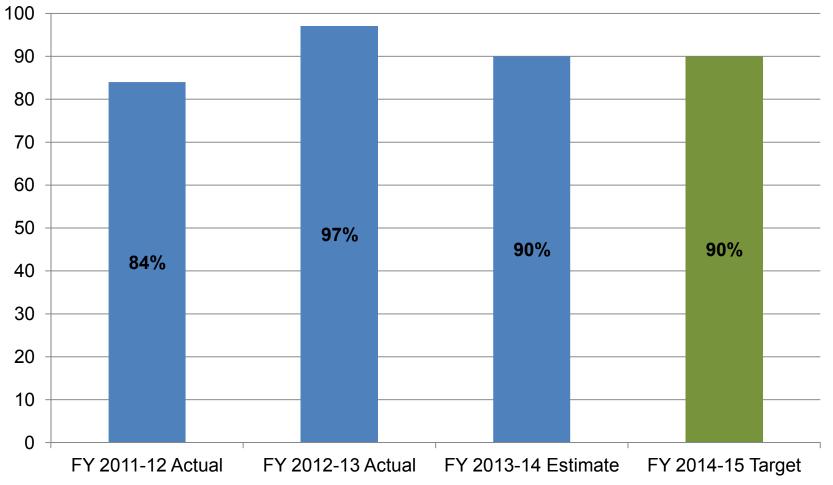
Number of Building Projects Finalized



COUNTY OF SAN MATEC



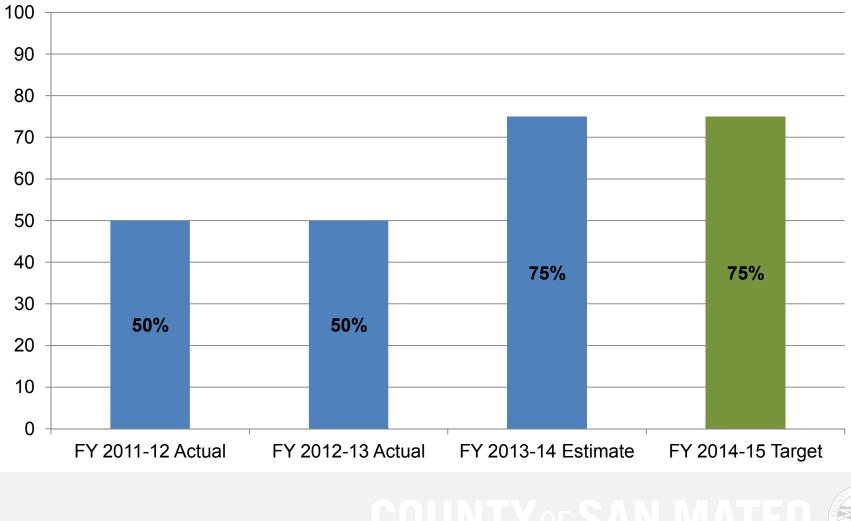
Percent of Customers Rating Overall Satisfaction as Good or Excellent



COUNTY OF SAN MATEO

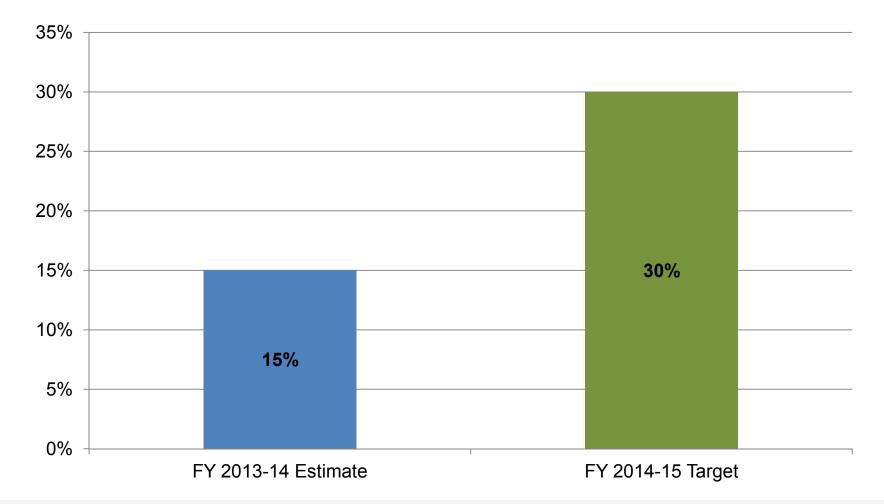


Percent of Outcome and Efficiency Goals and Benchmarks Met





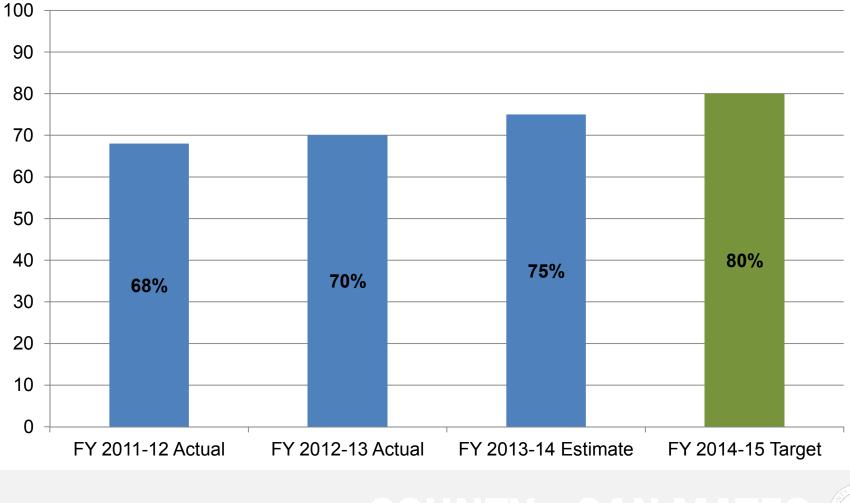
Emission Reduction Targets







Percent of Hearing Level Permits Processed Within Four Months





Budget Summary

- FY 2013-14
 - Total Sources: 9,333,938
 - Total Requirements: 12,447,947
 - Net County Cost: 3,114,009
 - Funded FTEs: 47.4

- FY 2014-15
 - Total Sources:7,858,254
 - Total Requirements: 11,035,068
 - Net County Cost: 3,176,814
 - Funded FTEs: 48.4



Fiscal Year 2013-15 HIGHLIGHTS

- Williamson Act update
- Plan Princeton and Coastside Transportation Management Plan
- Highway 1 pedestrian crossings and vehicle left turn lanes
- Middlefield Road Improvements
- NFO zoning amendments
- Implementation of 2012 Housing Element
- Completion of 2015 Housing Element





Fiscal Year 2013-15 HIGHLIGHTS cont'd

- Subdivision, grading, and tree removal regulation updates
- Revised Big Wave project and Ascension Heights subdivision
- Improved code compliance and stormwater compliance programs
- Improved public facing permit database
- Highway 1 Parallel Trail Grant Applications
- California Coastal Trail at Surfers Beach



Fiscal Year 2015-17 PRIORITIES

- Second and third phases of NFO zoning amendments
- Implementation of Climate Action Plan
- Implementation of 2015 Housing Element
- Design, construction, and implementation of transportation improvements
- Updates to General Plan Land Use, Open Space, and Conservation Elements
- Ongoing permit streamlining and stormwater compliance efforts
- Continued improvements to Accela and GIS



